



Toggle Fullscreen mode with this button above





DGLVR Application Ranking Criteria 12/11/2014

If you are reading this, then you are successfully seeing the webinar video. In addition to audio on the webinar, we have opened a phone conference line to allow attendees to listen and ask questions directly: 866-823-7699. Please use either the webinar audio or conference line, but not both (will produce feedback)

Audio also available via phone: 866-823-7699

Webinar, including Q&A, will be recorded and available later. www.dirtandgravelroads.org

PENNSTATE



Center for Dirt and Gravel Road Studies



center home

center info

calendar

news

resources

edu/training

Webinars:

In an effort to better communicate the many changes occurring within the Program, the PSU Center for Dirt and Gravel Roads will be scheduling a series of webinars in the coming months. The webinars will be directed at Conservation Districts, although anyone can join and there is no fee. These webinars will be topic-specific, not general program updates as some past webinars have been. The webinars will consist of 20-40 minutes of presentation, followed by 40-60 minutes of Q&A or discussion (90 minute max).



Webinar Link (no registration needed if you sign in as a guest): https://meeting.psu.edu/cdqrs/

Audio also available via phone: 866-823-7699

For assistance, call: 814-865-5355

webinars

1 20 2044 C 12 4 P 12

FY 2014-15 District Allocations

- First batch of 18 Assignment Agreements on way to comptroller this week, advances for those Districts expected in 4-6 weeks.
- The quicker your assignment agreement was received by SCC, the sooner you will get your advance.
- FY 2015-16 should go back to normal schedule with advances in fall 2015.






- Example Template
- Additional Considerations
- Ideas from Other Districts
- Feedback & Discussion

Audio also available via phone: 866-823-7699

DG&LVR Administrative Manual Approved by SCC 11/12/14

- 1) Introduction
- 2) SCC Role
- 3) Conservation District Role
- 4) Quality Assurance Board Role
- 5) Applicant Role
- 6) Center for Dirt and Gravel Roads
- 7) Additional Policies
- 8) Permits and Other Requirements

Appendices (Appendix Q: Proj Ranking Criteria)



Quality Assurance Board

Four member board (2 CD, PAFBC, NRCS) that makes recommendations to District Board.

- Policy Recommendations
- Funding Recommendations

QAB Webinar and presentation available online

Audio also available via phone: 866-823-7699

- COUNTY SPECIFIC!
- Written criteria is required in each District.
- Should be specific to local priorities.
- Should have environmental focus
- REQUIRED the only way to answer: "why did you fund that project and not my project?"

Audio also available via phone: 866-823-7699

Has always been required.

 Now is the time to "revamp" and take LVR projects into consideration.

Audio also available via phone: 866-823-7699

- Probably the most important piece of paper in the Program for your county!
- Since the ranking criteria is basically your Districts "priorities" make it available to applicants:
 - Will emphasize environmental focus of program.
 - Will likely get better, more fitting applications.

Audio also available via phone: 866-823-7699

How to create or update

- CD staff work with QAB to create/update.
- QAB recommends to District Board for Approval.
- District Board approves and it essentially becomes policy.

Audio also available via phone: 866-823-7699



- Background
- Example Template
- Additional Considerations
- Ideas from Other Districts
- Feedback & Discussion

Audio also available via phone: 866-823-7699

- Center, Program, and "Policy and Planning" advisory workgroup created and distributed example ranking criteria October 2014.
- Online in MS Word format.
 - Use a little!
 - Use a lot!
 - Don't use at all!
- Make it your own based on LOCAL priorities.

Audio also available via phone: 866-823-7699

One ranking sheet or two?

D&G



paved LVR



Audio also available via phone: 866-823-7699

Poll Question

Will you have one set of ranking Criteria for both paved LVR and D&G applications, or separate?

Audio also available via phone: 866-823-7699

One ranking sheet or two?

Local decision!

- We chose to go with one in our example:
 - Stresses the fact that the focus on LVR projects is the same as the focus of D&G projects

Audio also available via phone: 866-823-7699

This document is provided only as an example. County QABs can use as little or as much of the information here as they desire to establish local priorities in project ranking.

Example Dirt, Gravel, and Low-Volume Road Grant Application Ranking 8/13/14

Select type of application
Unpaved (Dirt and Gravel)
Paved (Low Volume Road)

(15)

SECTION 1: APPLICATION VALIDATION

Note the validation criteria in Section 1 serve to insure a project is eligible. Feel free to insert additional county specific criteria.

Does this road site negatively impact a stream, lake, wetland, or other water body?

Will the proposed project reduce environmental impacts to a water body?

YES NO

Is someone from the applying entity "ESM Certified" within the past 5 year?

YES NO

Does the proposed application meet all SCC requirements (non-pollution, pipe size, etc.) YES NO

Does the proposed application meet all policies adopted by the local County QAB?

YES NO

Has the applicant identified and agreed to obtain all necessary permits?

YES NO

LVR ONLY: If the traffic count is known at this point, is it 500 vehicles per day or less?

YES NO

NO

LVR ONLY: Gount is required before contract is signed)

If any of the questions above are answered "NO", the application is currently not eligible for funding.

SECTION 2: APPLICATION RANKING

SEVERITY OF PROBLEM

Feel free to delete criteria, add criteria, or change weighting of criteria to better fit local County needs.

- "Modified" Worksite Assessment:
 - a. Road Drainage to Stream: none-0 Slight-5 Moderate-10 Severe-15
 - b. WetSite Conditions: Dry-0 Saturated Ditches-3 Roadside Springs-5 (10 Flow in Ditches-7 Saturated Base-10
 - c. Road Surface Condition
 - <u>LVR</u> EVALUATION: Pavement Condition: good-0 fair, some cracking-5 Poor, cracking, unevenness-7 Damaged-10 Severely Damaged-15
 - ii. <u>D&G</u> EVALUATION: Hard Gravel-0 Mixed Stone-5 Soft Stone-7 Mixed stone/dirt/dust-10 Severe Dust-15
 - d. Road Slope: <5%-0 5-10%-5 >10%-10
 - e. Road Shape (cross-slope/crown): Good-0 Fair-3 Poor-5
 - f. Slope to Stream: <30%-<u>0</u> 30-60%-<u>3</u> >60%-<u>5</u>
 - g. **Distance to Stream:** >100'-<u>0</u> 50'-100'-<u>3</u> <50'/crossing-<u>5</u>
 - h. Outlets to Stream: None-0 Near Stream-3 Directly to Stream-5
 - i. Outlet/BleederStability: Stable-0 Moderate-3 Unstable-5
 - . Road Ditch Stability: Stable-0 Fair-3 Poor-7 Unstable-10
 - k. Road Bank Stability: Stable-0 Fair-3 Poor-7 Unstable-10 (10)
 - l. Average Canopy Cover: Moderate-0 Minimal-3 Heavy-5 (5)
 - m. Off-ROW Impacts resolved: None-0 Minimal-3 Some-7 Many-10

Note the assessment above has been modified from the original version. Feel free to use the original version or change the score to reflect county priorities. Regardless of the method used, sites should be re-evaluated when they are applied for. Outdated GIS assessment

Modified Assessment Subtotal: (110)

Example Template

2.	Classificat	ion of stream or waterbo	dy impact	ed:			
	Warmwate	er Fishery-10 Coldwate	r Fishery-2	0 HQ/E	V/drinking water-30	(30)	
					_		
EFFEC	TIVENESS OF	SOLUTION					
3.	Degree to	which project remediate	s impact to	waterb	odv:		
٠.	_	Moderately-10	Highly-30	***********	most completely- 50	(50)	
	Silgitaly- <u>u</u>	Widderately-10	riigiriy- <u>30</u>	All	nost completely- <u>so</u>	(50)	
	Dogranto	which project improves	roods				
4.				_			
	Slightly- <u>u</u>	Moderately- <u>5</u>	Highly- <u>10</u>	EX	tremely high- <u>15</u>	(15)	
_							
5.		tiveness: How much "en				•	
	Low ben/\$	6- <u>0</u> Moderate ben/\$- <u>10</u>	High ben	/\$- <u>30</u> V	ery high ben/\$- <u>50</u>	(50)	
OTHE	R FACTORS						
6.	In-Kind Co	ntributions from Applica	nt:			(15)	
	1to 10%-5	10-25%-10	Over 25%	-15			
	_	_					
7.	Did applica	ant contact CD about this	specificp	roiect be	fore submitting applicati	ion: (15)	
	No-0	Discussed site details w					
	<u>-</u>				<u></u>		
						Point Summary:	
		ing criteria is weighted toward : have moderate to severe enviror	mental	Sev	erity of Problem:	(140 possible points)	
		igh to very high benefit solutions.		Effective	eness of Solution:	(115 possible points)	
	QAB is encouraged to customize this to best fit your				Other Factors:	(45 possible points)	
	county's needs.				TOTAL SCORE:	(300 possible points)	
					TOTAL SCORE		
ОТ	OTHER CONCIDERATIONS: Some other factors that your local OAR may want to consider						
<u> </u>	OTHER CONSIDERATIONS: Some other factors that your local QAB may want to consider: • Types of road use (residential, school bus route, timber, agriculture, etc.)						
	Are all necessary permits already in-hand or applied for?						
	Addressing road hazards. Your QAB is encouraged to customize this.			tomize this evaluation to			
	Past working relationship with applicant within Program. circumstances in your county. You may develop a j				You may develop a joint		
		ed minimum score in order to			D&G and LVR ranking sheet suc		
		of project within MS4 or TMD	L or Combin	ed Sewer	develop separate rankings for [
		regions.	ne" eveter-		Any ranking criteria used should		
	 Presence or absence of "curb and gutter" systems. Flooding or winter icing issues on the road. program and Center staff would be glad to review. 				· · · · · · · · · · · · · · · · · · ·		
	Future road use plans (developments drilling etc)				ranking criteria on request.		

Will provide download link at end of presentation.

Collaboration with other agencies or projects.

xample Dirt, Gravel, and Low-V	/olume	e Road Grant	Select typ		lication and Gravel)
pplication Ranking 8/13/14			Paved	(Low Vo	olume Road)
Note the validation criteria in Section 1 serve to insure a project is eligible. Feel free to insert additional county specific criteria.					
oes this road site negatively impact a sti	ream. la	ke. wetland. or other w	ater body?	YES	NO
Application as the applicant identified and agreed to th	o obtain this poi	all necessary permits? nt, is it 500 vehicles per ned)	day or less?	YES YES	NO NO unavailable
SECTION 2: APPLICATION RANKING					
SECTION 2: APPLICATION RANKING EVERITY OF PROBLEM		Feel free to delete criteria, ac of criteria to better fit local C		nge weight	ting
		· ·		nge weight	ting
VERITY OF PROBLEM		of criteria to better fit local C	ounty needs.		(15)
VERITY OF PROBLEM 1. "Modified" Worksite Assessment:	ne- <u>0</u> S	of criteria to better fit local C	Severe- <u>15</u>		
1. "Modified" Worksite Assessment: a. Road Drainage to Stream: no b. Wet Site Conditions: Dry-0 Flow in Ditches-7 Saturated B	ne- <u>0</u> S Saturate	of criteria to better fit local C	Severe- <u>15</u>		(15)
1. "Modified" Worksite Assessment: a. Road Drainage to Stream: no b. Wet Site Conditions: Dry-0 Flow in Ditches-7 Saturated B c. Road Surface Condition	one- <u>0</u> S Saturate Base- <u>10</u>	of criteria to better fit local C Slight- <u>5</u> Moderate- <u>10</u> ed Ditches- <u>3</u> Roadside	Severe- <u>15</u> Springs- <u>5</u>		(15)
1. "Modified" Worksite Assessment: a. Road Drainage to Stream: no b. Wet Site Conditions: Dry-0 Flow in Ditches-7 Saturated B c. Road Surface Condition i. LVR EVALUATION: Pavemen	one- <u>0</u> S Saturate Base- <u>10</u> ot Condit	of criteria to better fit local C Slight-5 Moderate-10 ed Ditches-3 Roadside tion: good-0 fair, sor	Severe- <u>15</u> Springs- <u>5</u> ne cracking- <u>5</u>		(15)
1. "Modified" Worksite Assessment: a. Road Drainage to Stream: no b. Wet Site Conditions: Dry-0 Flow in Ditches-7 Saturated B c. Road Surface Condition i. LVR EVALUATION: Pavement Poor, cracking, unevenness-	one- <u>0</u> S Saturate Base- <u>10</u> ot Condit	of criteria to better fit local Confidence of the confidence of th	Severe- <u>15</u> Springs- <u>5</u> ne cracking- <u>5</u> naged- <u>15</u>		(15)
1. "Modified" Worksite Assessment: a. Road Drainage to Stream: no b. Wet Site Conditions: Dry-0 Flow in Ditches-7 Saturated B c. Road Surface Condition i. LVR EVALUATION: Pavement Poor, cracking, unevenness- ii. D&G EVALUATION: Hard Gra	one- <u>0</u> S Saturate Base- <u>10</u> ot Condit <u>7</u> Dam avel- <u>0</u>	of criteria to better fit local Confidence of the confidence of th	Severe- <u>15</u> Springs- <u>5</u> ne cracking- <u>5</u> naged- <u>15</u>		(15)
1. "Modified" Worksite Assessment: a. Road Drainage to Stream: no b. Wet Site Conditions: Dry-0 Flow in Ditches-7 Saturated B c. Road Surface Condition i. LVR EVALUATION: Pavemen Poor, cracking, unevenness- ii. D&G EVALUATION: Hard Gri	ne-0 S Saturate Sase-10 nt Condit 7 Dam avel-0	of criteria to better fit local Consisting to the consistency of the c	Severe- <u>15</u> Springs- <u>5</u> ne cracking- <u>5</u> naged- <u>15</u> one- <u>7</u>		(15) (10) (15)
1. "Modified" Worksite Assessment: a. Road Drainage to Stream: no b. Wet Site Conditions: Dry-0 Flow in Ditches-7 Saturated B c. Road Surface Condition i. LVR EVALUATION: Pavemen Poor, cracking, unevenness- ii. D&G EVALUATION: Hard Gra h. Outlets to Stream: None-0 i. Outlet/Bleeder Stability: Stal	Saturate Sase-10 at Condit 7 Dam avel-0 Near Str ble-0 Near Str	of criteria to better fit local Consisting to the consistency of the c	Severe-15 Springs-5 ne cracking-5 naged-15 one-7		(15) (10) (15) (15)
1. "Modified" Worksite Assessment: a. Road Drainage to Stream: no b. Wet Site Conditions: Dry-0 Flow in Ditches-7 Saturated B c. Road Surface Condition i. LVR EVALUATION: Pavement Poor, cracking, unevenness- ii. D&G EVALUATION: Hard Gra h. Outlets to Stream: None-0 i. Outlet/Bleeder Stability: Stal j. Road Ditch Stability: Stable-0	Saturate Sase-10 at Condit T Dam avel-0 Near Str ble-0 Near-3	of criteria to better fit local Considerate. Silight-5 Moderate-10 ed Ditches-3 Roadside tion: good-0 fair, sor naged-10 Severely Dar Mixed Stone-5 Soft Stoppers Directly to Streem John Streem Jo	Severe- <u>15</u> Springs- <u>5</u> ne cracking- <u>5</u> naged- <u>15</u> one- <u>7</u> aam- <u>5</u>		(15) (10) (15) (15) (5) (5) (10)
1. "Modified" Worksite Assessment: a. Road Drainage to Stream: no b. Wet Site Conditions: Dry-0 Flow in Ditches-7 Saturated B c. Road Surface Condition i. LVR EVALUATION: Pavemen Poor, cracking, unevenness- ii. D&G EVALUATION: Hard Gra h. Outlets to Stream: None-0 i. Outlet/Bleeder Stability: Stal	Saturation	of criteria to better fit local Communication: good-0 fair, sorting good-10 Severely Dar Mixed Stone-5 Soft Stone-10 December 10 Severely to Street Woderate-3 Unstable-10 Poor-7 Unstable-11 Poor-7 Unstable-11	Severe- <u>15</u> Springs- <u>5</u> ne cracking- <u>5</u> naged- <u>15</u> one- <u>7</u> aam- <u>5</u>		(15) (10) (15) (15)

Example Template

Classification of stream or <u>waterbody</u> impacted: <u>Warmwater</u> Fishery- <u>10</u> Coldwater Fishery- <u>20</u> HQ/EV/drinking water- <u>30</u>	(30)
EFFECTIVENESS OF SOLUTION	
Degree to which project remediates impact to waterbody: Slightly-0 Moderately-10 Highly-30 Almost completely-50	(50)
Solution 5. Cost effectiveness: How much "environmental benefit per dollar" (benefit per cost)? Low ben/\$-0 Moderate ben/\$-10 High ben/\$-30 Very high ben/\$-50	(15) (50)
OTHER FACTORS	
7. No- <u>u</u> Discussed site details with CD- <u>10</u> Metw/CD on site- <u>15</u>	5)
Deliat Communication	_
This sample ranking criteria is weighted toward applications that have moderate to severe environmental problems, and high to very high benefit solutions. Your QAB is encouraged to customize this to best fit your county's needs. Point Summan Severity of Problem:	rs) ts) rs)
OTHER CONSIDERATIONS: Some other factors that your local QAB may want to consider: • Types of road use (residential, school bus route, timber, agriculture, etc.)	
 Are all necessary permits already in-hand or applied for? Addressing road hazards. Your QAB is encouraged to customize this evaluat	ion to
Past working relationship with applicant within Program. A required minimum score in order to be eligible for funding D&G and LVR ranking sheet such as this, or your may develop a	-
Location of project within MS4 or TMDL or Combined Sewer develop separaterankings for D&G and LVR applic	ations.
Other thoughts	ssto all olicies. /our

This document is provided only as an exam	pple. County QABs can use as li	ttle or as much of the information		
here as they desire to establish local priorit	ties in project ranking.			
		Select type of application		
Example Dirt, Gravel, and Low-Vo	olume Road Grant	Unpaved (Dirt and Gravel)		
Application Ranking 8/13/14		Paved (Low Volume Road)		
Note the validation criteria in Section 1 serve to insure a project is eligible. Feel free to insert additional county specific criteria.				
Does this road site negatively impact a stre	eam lake wetland or otherwa	circle choice ater body? YES NO		
Wilss Do Applicati Do Has the applicant identified and agreed to LVR ONLY: If the traffic count is known at t	obtain all necessary permits? his point, is it 500 vehicles per act is signed)	YES NO day or less? YES NO unavailable		
If any of the questions above are ans		id criteria, or change weighting		
SEVERITY OF PROBLEM	of criteria to better fit local Co			
1. "Modified" Worksite Assessment: a. Road Drainage to Stream: non b. Wet Site Conditions: Dry-0 S Flow in Ditches-7 Saturated Ba c. Road Surface Condition i. LVR EVALUATION: Pavement Poor, cracking, unevenness-7 ii. D&G EVALUATION: Hard Grav	Saturated Ditches-3 Roadside ise-10 Condition: good-0 fair, son Damaged-10 Severely Dan	Springs- <u>5</u> (10) (15) ne cracking- <u>5</u> naged- <u>15</u>		
h. Outlets to Stream: None-0 N i. Outlet/Bleeder Stability: Stabi				
j. Road Ditch Stability: Stable-0				
k. Road Bank Stability: Stable-0				
l. Average Canopy Cover: Mode		(5)		
m. Off-ROW Impacts resolved: No				
Note the assessment above has been modified from the version. Feel free to use the original version or change reflect county priorities. Regardless of the method use be re-evaluated when they are applied for. Outdated G	the scores to d, sites should Modified Asses	sment Subtotal: (110)		

Example Template

 Classification of stream or <u>waterbody</u> impact <u>Warmwater</u> Fishery-<u>10</u> Coldwater Fishery- 	
EFFECTIVENESS OF SOLUTION	
Degree to which project remediates impact Slightly-0 Moderately-10 Highly-3	0 Almost completely- <u>50</u> (50)
5. Cost effectiveness: How much "environmer Low ben/\$-0 Moderate ben/\$-10 High be	
	11/2-30 Very High Deri/2-30
OTHER FACTORS	
7.	lisc
No- <u>0</u> Discussed site details with CD- <u>10</u>	Met w/CD on site- <u>15</u>
This sample ranking criteria is weighted toward applications that have moderate to severe environmental problems, and high to very high benefit solutions. Your QAB is encouraged to customize this to best fit your county's needs.	Severity of Problem:(140 possible points) Effectiveness of Solution:(115 possible points) Other Factors:(45 possible points) TOTAL SCORE:(300 possible points)
OTHER CONSIDERATIONS: Some other factors that y Types of road use (residential, school bus route, to Are all necessary permits already in-hand or apple Addressing road hazards. Past working relationship with applicant within P A required minimum score in order to be eligible Location of project within MS4 or TMDL or Comb Overflow regions Other t	imber, agriculture, etc.) ed for? Your QAB is encouraged to customize this evaluation to circumstances in your county. You may develop a joint D&G and LVR ranking sheet such as this, or you may

Example Template

This document is provided only as an example. County QABs can use as little or as much of the information here as they desire to establish local priorities in project ranking.

Example Dirt, Gravel, and I Application Ranking 8/13/14 Choice of D&G or Paved LVR

Select type of application
Unpaved (Dirt and Gravel)
Paved (Low Volume Road)

SECTION 1: APPLICATION VALIDATION

Note the validation criteria in Section 1 serve to insure a project is eligible. Feel free to insert additional county specific criteria.

circle choice

Does this road site negatively impact a stream, lake, wetland, or other water body? YES NO Will the proposed project reduce environmental impacts to a water body? YES NO Is someone from the applying entity "ESM Certified" within the past 5 year? YES NO Does the proposed application meet all SCC requirements (non-pollution, pipe size, etc.) YES NO Does the proposed application meet all policies adopted by the local County QAB? YES NO Has the applicant identified and agreed to obtain all necessary permits? YES NO LVR ONLY: If the traffic count is known at this point, is it 500 vehicles per day or less? YES NO unavailable

(note traffic count is required before contract is signed)

If any of the questions above are answered "NO", the application is currently not eligible for funding.

Audio also available via phone: 866-823-7699

For assistance, call: 814-865-5355

Application Validation Page 1, top

Example Template

This document is provided only as an example. County QABs can use as little or as much of the information here as they desire to establish local priorities in project ranking.

Grant

Example D

Yellow are notes or instructions: delete them!

Sel	lect type of	appl	ication
	Unpaved	(Dirt	and Gravel)

Paved (Low Volume Road)

Application Name of 19/14

SECTION 1: APPLICATION VALIDATION

Note the validation criteria in Section 1 serve to insure a project is eligible. Feel free to insert additional county specific criteria.

circle choice

Does this road site negatively impact a stream, lake, wetland, or other water body? YES NO Will the proposed project reduce environmental impacts to a water body? YES NO Is someone from the applying entity "ESM Certified" within the past 5 year? YES NO Does the proposed application meet all SCC requirements (non-pollution, pipe size, etc.) YES NO Does the proposed application meet all policies adopted by the local County QAB? YES NO Has the applicant identified and agreed to obtain all necessary permits? YES NO LVR ONLY: If the traffic count is known at this point, is it 500 vehicles per day or less? YES NO unavailable

(note traffic count is required before contract is signed)

If any of the questions above are answered "NO", the application is currently not eligible for funding.

Audio also available via phone: 866-823-7699

For assistance, call: 814-865-5355

Application Validation Page 1, top

Example Template

This document is provided only as an example. County OARs can use as little or as much of the information

"Yes" required for all questions to determine eligibility before actual ranking begins

SECTION 1: API ATION VALIDATION	eligible el free to insert additional county spe	criteria.	
		sirsle o	hoice
Does this road site negatively impact a stre	am, lake, wetland, or other water body?	YES	NO
Will the proposed project reduce environm	ental impacts to a water body?	YES	NO
Is someone from the applying entity "ESM (Certified" within the past 5 year?	YES	NO
Does the proposed application meet all SCO	C requirements (non-pollution, pipe size, etc	:.)YES	NO
Does the proposed application meet all pol	icies adopted by the local County QAB?	YES	NO
Has the applicant identified and agreed to d	obtain all necessary permits?	YES	NO
LVR ONLY: If the traffic count is known at the	nis point, is it 500 vehicles per day or less?	YES	NO unavailable
(note traffic count is required before contra	act is signed)		
If any of the auestions, above are ansy	wered "NO", the application is currently not eligible	for funding	7

Audio also available via phone: 866-823-7699

For assistance, call: 814-865-5355

Application Validation Page 1, top

This document is provided only as an exam here as they desire to establish local priorit				
Example Dirt, Gravel, and Low-Vo	olume Road Grant	Select type of application Unpaved (Dirt and Gravel)		
Application Ranking 8/13/14		Paved (Low Volume Road)		
	Note the validation criteria in Section	on 1 serve to insure a project is		
SECTION 1: APPLICATION VALIDATION	eligible. Feel free to insert addition			
Does this road site negatively impact a stre	am, lake, wetland, or other wa			
Applicati	on Valid	dation		
Has the applicant identified and agreed to		YES NO		
LVR ONLY: If the traffic count is known at the (note traffic count is required before control		day or less? YES NO unavailable		
If any of the questions above are ans	* '	ntly not eligible for funding.		
1. "Modified" Worksite Assessment: a. Road Drainage to Stream: non b. WetSite Conditions: Dry-0 S Flow in Ditches-7 Saturated Ba c. Road Surface Condition i. LVR EVALUATION: Pavement Poor, cracking, unevenness-7 ii. D&G EVALUATION: Hard Grav	of criteria to better fit local Co e-0 Slight-5 Moderate-10 faturated Ditches-3 Roadside: se-10 Condition: good-0 fair, son Damaged-10 Severely Dam	Severe- <u>15</u> (15) Springs- <u>5</u> (10)(15) ne cracking- <u>5</u> naged- <u>15</u>		
Problem				
h. Outlets to Stream: None- <u>0</u> N				
i. Outlet/Bleeder Stability: Stable 0				
 j. Road Ditch Stability: Stable-0 k. Road Bank Stability: Stable-0 				
l. Average Canopy Cover: Mode		(5)		
m. Off-ROW Impacts resolved: No				
Note the assessment above has been modified from the version. Feelfree to use the original version or change reflect county priorities. Regardless of the method use be re-evaluated when they are applied for. Outdated G	the scores to d, sites should Modified Asses	sment Subtotal:(110)		

Example Template

Classification of stream or <u>waterbody</u> impacted: <u>Warmwater</u> Fishery- <u>10</u> Coldwater Fishery- <u>20</u> HQ/EV/drinking water- <u>30</u> (30)					
EFFECTIVENESS OF SOLUTION					
Degree to which project remediates impact to waterbody: Slightly-0 Moderately-10 Highly-30 Almost completely-50 (50)					
Solution					
 Cost effectiveness: How much "environmental benefit per dollar" (benefit per cost)? Low ben/\$-0 Moderate ben/\$-10 High ben/\$-30 Very high ben/\$-50 (50) 					
OTHER FACTORS					
6. Misc 5)					
No-0 Discussed site details with CD-10 Met w/CD on site-15					
This sample ranking criteria is weighted toward applications that have moderate to severe environmental problems, and high to very high benefit solutions. Your QAB is encouraged to customize this to best fit your county's needs. Point Summary: Severity of Problem:					
OTHER CONSIDERATIONS: Some other factors that your local QAB may want to consider: Types of road use (residential, school bus route, timber, agriculture, etc.) Are all necessary permits already in-hand or applied for? Addressing road hazards. Past working relationship with applicant within Program. A required minimum score in order to be eligible for funding. Location of project within MS4 or TMDL or Combined Sewer Overflow regions					
Other thoughts					

Assessment

 Existing Worksites have been assessed with "dirty dozen" assessment that scores them from 0-100.

Link to assessment info provided at end.

Audio also available via phone: 866-823-7699

Poll Question

Does your current application ranking consider "GIS assessment score"?

Audio also available via phone: 866-823-7699

Example Template

SEVERITY OF PROBLEM

Modified Assessment

(15)
(10)
(15)
(10)
(5)
(5)
(5)
(5)
(5)
(10)
(10)
(5)
(10)
ition

Note the assessment above has been modified from the original version. Feel free to use the original version or change the scores to reflect county priorities. Regardless of the method used, sites should be re-evaluated when they are applied for. Outdated GIS assessment

Problem Evaluation
Page 1, bottom
Modified Assessment Subtotal:______(110)

Why not just use criteria: "GIS Score = ____pts?

You can, but:

- Better to have actual criteria on the form.
- Gives you the ability to customize.
- Score is outdated in most cases (2008?, 2000?).
- Modified assessment makes it necessary to do current evaluation.

Audio also available via phone: 866-823-7699

Example Template

Problem Evaluation

2. Classification of stream or waterbody impacted:

Warmwater Fishery-10 Coldwater Fishery-20 HQ/EV/drinking water-30 _____(30)

Audio also available via phone: 866-823-7699

For assistance, call: 814-865-5355

Problem Evaluation Page 2, top

Problem Evaluation Summary

1) Modified Assessment 110

2) Water Classification 30

140 possible points

Audio also available via phone: 866-823-7699

Problem Evaluation Summary

1) Modified Assessment 110 300? 50?

2) Water Classification 30 20? 45? 0?

140 ??? possible points

These are example only. Please use as much or as little as you would like in creating your local criteria!

Audio also available via phone: 866-823-7699

Example Dirt, Gravel, and Low-Volume Road Grant Application Ranking 8/13/14	Select type of application Unpaved (Dirt and Gravel) Paved (Low Volume Road)
Note the validation criteria in Sectio	n 1 serve to insure a project is
SECTION 1: APPLICATION VALIDATION eligible. Feel free to insert additional	
Does this road site negatively impact a stream, lake, wetland, or other wa	circle choice ter body? YES NO
Application Valid	
Ha's the applicant identified and agreed to obtain all necessary permits? LVR ONLY: If the traffic count is known at this point, is it 500 vehicles per c	YES NO day or less? YES NO unavailable
(<u>note</u> traffic count is required before contract is signed) If any of the questions above are answered "NO", the application is curren	tly not eligible for funding.
SECTION 2: APPLICATION RANKING Feel free to delete criteria, add of criteria to better fit local Co	
1. "Modified" Worksite Assessment:	
a. Road Drainage to Stream: none-0 Slight-5 Moderate-10	
 b. Wet Site Conditions: Dry-0 Saturated Ditches-3 Roadside S Flow in Ditches-7 Saturated Base-10 	prings- <u>5</u> (10)
c. Road Surface Condition	(15)
i. <u>LVR</u> EVALUATION: Pavement Condition: good- <u>0</u> fair, som	~ =
Poor, cracking, unevenness-7 Damaged-10 Severely Dam	_
ii. <u>D&G</u> EVALUATION: Hard Gravel- <u>0</u> Mixed Stone- <u>5</u> Soft Sto	ne- <u>/</u>
Problem	
h. Outlets to Stream: None-0 Near Stream-3 Directly to Strea	ım- <u>5</u> (5)
h. Outlets to Stream: None-0 Near Stream-3 Directly to Streati. Outlet/Bleeder Stability: Stable-0 Moderate-3 Unstable-5	(5)
h. Outlets to Stream: None-0 Near Stream-3 Directly to Streati. Outlet/Bleeder Stability: Stable-0 Moderate-3 Unstable-5 j. Road Ditch Stability: Stable-0 Fair-3 Poor-7 Unstable-10	(5)
h. Outlets to Stream: None-0 Near Stream-3 Directly to Strea i. Outlet/Bleeder Stability: Stable-0 Moderate-3 Unstable-5 j. Road Ditch Stability: Stable-0 Fair-3 Poor-7 Unstable-10 k. Road Bank Stability: Stable-0 Fair-3 Poor-7 Unstable-10	(5) (10)
h. Outlets to Stream: None-0 Near Stream-3 Directly to Streati. Outlet/Bleeder Stability: Stable-0 Moderate-3 Unstable-5 j. Road Ditch Stability: Stable-0 Fair-3 Poor-7 Unstable-10	(5) (10) (10) (10) (5)

Example Template

Classification of stream or waterbody impacted: Warmwater Fishery-10 Coldwater Fishery-20 HQ	/EV/drinking water- <u>30</u> (30)
EFFECTIVENESS OF SOLUTION	
 Degree to which project remediates impact to wate. Slightly-0 Moderately-10 Highly-30 	body: klmost completely- <u>50</u> (50)
5. Cost effectiveness: How much "environmental bene Low ben/\$-0 Moderate ben/\$-10 High ben/\$-30	fit per dollar" (benefit per cost)?
OTHER FACTORS	
o. Mis	5)
No- <u>0</u> Discussed site details with CD- <u>10</u> Met v	v/CD on site- <u>15</u>
applications that have moderate to severe environmental	verity of Problem:
OTHER CONSIDERATIONS: Some other factors that your local Types of road use (residential, school bus route, timber, agr Are all necessary permits already in-hand or applied for? Addressing road hazards. Past working relationship with applicant within Program. A required minimum score in order to be eligible for fundin Location of project within MS4 or TMDL or Combined Sewe	Your QAB is encouraged to customize this evaluation to circumstances in your county. You may develop a joint D&G and LVR ranking sheet such as this, or you may develop separate rankings for D&G and LVR applications. Any ranking criteria used should insure equal access to all plicies.

Many existing criteria evaluate the problem.

What about the other half of the equation?

 Criteria should also look at the degree to which the project will resolve the problem.

Audio also available via phone: 866-823-7699

EFFECTIVENESS OF SOLUTION

Degree to which project remediates impact to waterbody:

Slightly-<u>0</u> Moderately-<u>10</u> Highly-<u>30</u> Almost completely-<u>50</u> _____(50)

Degree to which project improves road:

Slightly-<u>0</u> Moderately-<u>5</u> Highly-<u>10</u> Extremely high-<u>15</u> _____(15)

5. Cost effectiveness: How much "environmental benefit per dollar" (benefit per cost)?

Low ben/\$-<u>0</u> Moderate ben/\$-<u>10</u> High ben/\$-<u>30</u> Very high ben/\$-<u>50</u> _____(50)

Audio also available via phone: 866-823-7699

EFFECTIVENESS OF SOLUTION

3. Degree to which project remediates impact to waterbody:

Slightly-0 Moderately-10 Highly-30 Almost completely-50 (50)

• <u>Degree to which project remediates impact to waterbody</u>: How much of the identified environmental problem will be remediated as a result of the project? For example, an application for pavement or DSA that ignores drainage may only provide marginal environmental benefit, while a comprehensive drainage improvement project may all but eliminate road impacts on the stream.

Audio also available via phone: 866-823-7699

Degree to which project improves road:

Slightly-**0** Moderately-**5** Highly-**10** Extremely high-**15** _____(15)

• <u>Degree to which project improves road</u>: How much of the problems with the road itself will be remediated as a result of the project? For example, a base-stabilization project on a road that is cracking, rutting, or potholed would rank high. A project that focuses solely on environmental benefits (streambank stabilization, Off ROW issues, etc.) may not provide much road improvement.

Audio also available via phone: 866-823-7699

- Cost effectiveness: How much "environmental benefit per dollar" (benefit per cost)?
 Low ben/\$-0 Moderate ben/\$-10 High ben/\$-30 Very high ben/\$-50 (50)
 - Cost effectiveness: How much "environmental benefit per dollar" (benefit per cost)?: Examples of high "benefit per dollar" projects may include: projects that focus on low-cost drainage improvements (new pipes, underdrain, French mattress, etc.) over road surface improvements; projects that replace stream crossing structures to stabilize a stream channel and avoid gravel bar formation. Examples of low "benefit per dollar" project may include projects that focus on base stabilization and road surface over drainage improvements; or projects focusing on expensive engineered BMPs.

3) Environmental improvement 50

4) Road improvement 15

5) Cost effectiveness 50

115 possible points

Evaluation of Solution

3) Environmental improvement 50-300? 20?

4) Road improvement 45 10? 60?

5) Cost effectiveness 50-100? 25?

115 ??? possible points

These are example only. Please use as much or as little as you would like in creating your local criteria!

Application Ranking

	Select type of application
Example Dirt, Gravel, and Low-Volume Road Grant	Unpaved (Dirt and Gravel)
Application Ranking 8/13/14	Paved (Low Volume Road)
Note the validation criteria in Section Eligible. Feel free to insert additional	I county specific criteria.
Does this road site negatively impact a stream, lake, wetland, or other wat	circle choice ter body? YES NO
Application Valid	
Has the applicant identified and agreed to obtain all necessary permits? LVR ONLY: If the traffic count is known at this point, is it 500 vehicles per d	YES NO lay or less? YES NO unavailable
(<u>note</u> traffic count is required before contract is signed) If any of the questions above are answered "NO", the application is current	tly not eligible for funding.
Feel free to delete criteria, add of criteria to better fit local Cou	
1. "Modified" Worksite Assessment:	
a. Road Drainage to Stream: none-0 Slight-5 Moderate-10	Severe- <u>15</u> (15)
b. Wet Site Conditions: Dry-0 Saturated Ditches-3 Roadside S	prings- <u>5</u> (10)
Flow in Ditches-7 Saturated Base-10	
c. Road Surface Condition	(15)
i IVR EVALUATION: Payament Condition: good-0 fair some	
 <u>LVR</u> EVALUATION: Pavement Condition: good-0 fair, some Poor, cracking, unevenness-7 Damaged-10 Severely Dama 	
 i. <u>LVR</u> EVALUATION: Pavement Condition: good-0 fair, some Poor, cracking, unevenness-7 Damaged-10 Severely Damaged: ii. <u>D&G</u> EVALUATION: Hard Gravel-0 Mixed Stone-5 Soft Stores 	aged- <u>15</u>
Poor, cracking, unevenness- <u>7</u> Damaged- <u>10</u> Severely Dama	aged- <u>15</u>
Poor, cracking, unevenness-7 Damaged-10 Severely Dama ii. D&G EVALUATION: Hard Gravel-0 Mixed Stone-5 Soft Store Problem h. Outlets to Stream: None-0 Near Stream-3 Directly to Stream	aged- <u>15</u> ne- <u>7</u>
Poor, cracking, unevenness-7 Damaged-10 Severely Dama ii. D&G EVALUATION: Hard Gravel-0 Mixed Stone-5 Soft Store Problem h. Outlets to Stream: None-0 Near Stream-3 Directly to Streat i. Outlet/Bleeder Stability: Stable-0 Moderate-3 Unstable-5	m- <u>5</u> (5)
Poor, cracking, unevenness-7 Damaged-10 Severely Dama ii. D&G EVALUATION: Hard Gravel-0 Mixed Stone-5 Soft Store Problem h. Outlets to Stream: None-0 Near Stream-3 Directly to Streat i. Outlet/Bleeder Stability: Stable-0 Moderate-3 Unstable-5 j. Road Ditch Stability: Stable-0 Fair-3 Poor-7 Unstable-10	m- <u>5</u> (5) (10)
Poor, cracking, unevenness-7 Damaged-10 Severely Damaged-10 Severely Damaged-10 Mixed Stone-5 Soft Stone Problem h. Outlets to Stream: None-0 Near Stream-3 Directly to Streat Outlet/Bleeder Stability: Stable-0 Moderate-3 Unstable-5 Road Ditch Stability: Stable-0 Fair-3 Poor-7 Unstable-10 k. Road Bank Stability: Stable-0 Fair-3 Poor-7 Unstable-10 Instable-10 Road Bank Stability: Stable-0 Fair-3 Poor-7 Unstable-10 Road Bank Stability: Stable-0 Fair-3 Road Bank Stability: Stable-0 Road Bank Stability: Stable-0 Road Bank Stability: Stable-0 Road Bank Stability: Stable-0 Road Bank Stabil	m- <u>5</u> (5) (10) (10)
Poor, cracking, unevenness-7 Damaged-10 Severely Dama ii. D&GEVALUATION: Hard Gravel-0 Mixed Stone-5 Soft Store Problem h. Outlets to Stream: None-0 Near Stream-3 Directly to Strea i. Outlet/Bleeder Stability: Stable-0 Moderate-3 Unstable-5 j. Road Ditch Stability: Stable-0 Fair-3 Poor-7 Unstable-10 k. Road Bank Stability: Stable-0 Fair-3 Poor-7 Unstable-10	m- <u>5</u> (5) (10) (10) (5)

Example Template

Classification of stream or waterbody impa Warmwater Fishery-10 Coldwater Fishery	
EFFECTIVENESS OF SOLUTION	
3. Degree to which project remediates impac Slightly- <u>0</u> Moderately- <u>10</u> Highly-	***************************************
5. Cost effectiveness: How much "environme	
Low ben/\$- <u>0</u> Moderate ben/\$- <u>10</u> High b	en/\$- <u>30</u> Very high ben/\$- <u>50</u> (50)
OTHER FACTORS	
7.	1isc s
No- <u>0</u> Discussed site details with CD- <u>1</u>	-
This sample ranking criteria is weighted toward applications that have moderate to severe environmental problems, and high to very high benefit solutions. Your QAB is encouraged to customize this to best fit your county's needs.	Severity of Problem:
OTHER CONSIDERATIONS: Some other factors that Types of road use (residential, school bus route, Are all necessary permits already in-hand or app Addressing road hazards. Past working relationship with applicant within A required minimum score in order to be eligible Location of project within MS4 or TMDL or Composition of the constant of the const	timber, agriculture, etc.) llied for? Your QAB is encouraged to customize this evaluation to circumstances in your county. You may develop a joint be for funding. D&G and LVR ranking sheet such as this, or you may develop separate rankings for D&G and LVR applications. Any ranking criteria used should insure equal access to all plicies.

Example Template

Miscellaneous

OTHER FACTORS

6.	6. In-Kind Contributions from Applicant:				(15)
	1to 10%- <u>5</u>	10-25%- <u>10</u>	Over 25%	<u>15</u>	
7.	Did applic			roject <u>before</u> submitting application: Met w/CD on site- <u>15</u>	(15)
8.	Is applicar	nt maintaining recently Recent projects still fu	-	ram projects properly: Yes (or first project)- <u>15</u>	(15)

Audio also available via phone: 866-823-7699

(15)

<u>Miscellaneous</u>

OTHER FACTORS

6. In-Kind Contributions from Applicant:

1to 10%-5

10-25%-**10**

Over 25%-15

• In-Kind Contributions from Applicant: Total in kind contributions from applicant, divided by total grant requested. Note that there are no statewide in-kind requirements. While in-kind should be encouraged, assigning too much value to in-kind in an application ranking process would work against poorer townships that may need grant funding the most.

Audio also available via phone: 866-823-7699

Miscellaneous

7. Did applicant contact CD about this specific project <u>before</u> submitting application: ______(15)
No-0 Discussed site details with CD-10 Met w/CD on site-15

Did applicant contact district before submitting
 application: Pre-applications meetings and site visits
 are highly encouraged in order to implement a project
 that is beneficial to all parties.

Audio also available via phone: 866-823-7699

<u>Miscellaneous</u>

- 8. Is applicant maintaining recently funded Program projects properly: ______(15)

 No-0 Recent projects still functional-10 Yes (or first project)-15
- Is applicant maintaining past Program projects properly: The extent to which applicants have maintained past funded projects within a reasonable project life expectancy. For example, are pipes and headwalls still functional; have they graded DSA to maintain road shape; etc. Districts can adopt their own policies and procedures for evaluation past projects.

Audio also available via phone: 866-823-7699

Miscellaneous

6) In- kind contributions 15

7) Pre application contact 15

8) Maintenance of past projects 15

45 possible points

<u>Miscellaneous</u>

6) In- kind contributions

15 25? 0?

7) Pre application contact

15 5? 40?

8) Maintenance of past projects 45 50? 75?

45 ??? possible points

These are example only. Please use as much or as little as you would like in creating your local criteria!

Example Point Totals

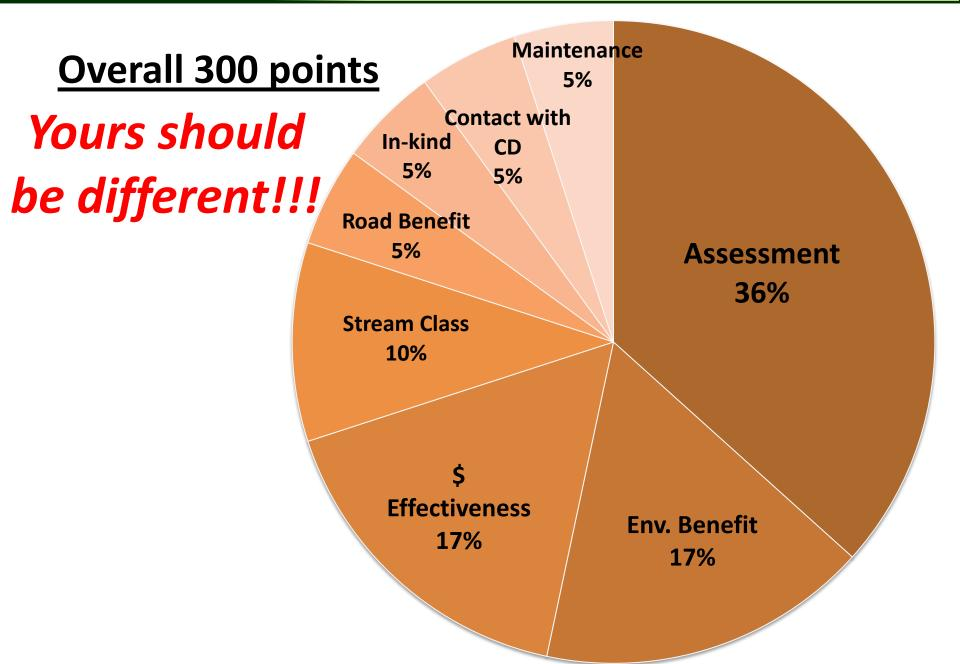
1-2) Problem 140

3-6) Solution 115

7-9) Misc 45

300 possible points

Yours should be different!!!



Application Ranking Criteria



Background

Example Template

Additional Considerations

Ideas from Other Districts

Feedback & Discussion

Audio also available via phone: 866-823-7699

Application Ranking

This do was a time and it and the same and the same of	No. 20 20 20 20 20 20 20 20 20 20 20 20 20
This document is provided only as an example. County QABs can use as little here as they desire to establish local priorities in project ranking.	tie or as much of the information
That are they desire to establish total pholitics in project funkliy.	
Example Dirt, Gravel, and Low-Volume Road Grant	Select type of application
	Unpaved (Dirt and Gravel)
Application Ranking 8/13/14	Paved (Low Volume Road)
Note the validation criteria in Section	1 serve to insure a project is
SECTION 1: APPLICATION VALIDATION eligible. Feel free to insert additional	
P	girgle choice
Does this road site negatively impact a stream, lake, wetland, or other wat Wi	ter body? YES NO
Application Valid	lation
Application valle	acion
Has the applicant identified and agreed to obtain all necessary permits?	YES NO
LVR ONLY: If the traffic count is known at this point, is it 500 vehicles per d	
(<u>note</u> traffic count is known at this point, is it 500 vehicles per d	ay or less? YES NO unavailable
If any of the questions above are answered "NO", the application is current	tly not eligible for funding.
SECTION 2: APPLICATION RANKING	
Feel free to delete criteria, add of criteria to better fit local Cou	
SEVERITY OF PROBLEM	arty riccus.
1. "Modified" Worksite Assessment:	
a. Road Drainage to Stream: none-0 Slight-5 Moderate-10	
b. Wet Site Conditions: Dry-0 Saturated Ditches-3 Roadside S	prings- <u>5</u> (10)
Flow in Ditches-7 Saturated Base-10	
c. Road Surface Condition	(15)
i. <u>LVR</u> EVALUATION: Pavement Condition: good- <u>0</u> fair, som	~ =
Poor, cracking, unevenness-7 Damaged-10 Severely Dama	-
ii. <u>D&G</u> EVALUATION: Hard Gravel- <u>0</u> Mixed Stone- <u>5</u> Soft Stor	ne- <u>7</u>
Problem	
Problem	
8	
h. Outlets to Stream: None-0 Near Stream-3 Directly to Strea	 **
i. Outlet/Bleeder Stability: Stable-0 Moderate-3 Unstable-5	(5)
j. Road Ditch Stability: Stable-0 Fair-3 Poor-7 Unstable-10	(10)
k. Road Bank Stability: Stable-0 Fair-3 Poor-7 Unstable-10	(10)
l. Average Canopy Cover: Moderate-0 Minimal-3 Heavy-5	(5)
m. Off-ROW Impacts resolved: None-0 Minimal-3 Some-7 N	/lany- <u>10</u> (10)
Note the assessment above has been modified from the original	
version. Feel free to use the original version or change the scores to reflect county priorities. Regardless of the method used, sites should	
be re-evaluated when they are applied for. Outdated GIS assessment Modified Assess	ment Subtotal:(110)

Other Considerations

Classification of stream or waterbody impacted: Warmwater Fishery-10 Coldwater Fishery-20 HQ/EV/drinking water-30 (30))			
EFFECTIVENESS OF SOLUTION				
3. Degree to which project remediates impact to waterbody: Slightly-0 Moderately-10 Highly-30 Almost completely-50(50)			
Solution 110)			
5. Cost effectiveness: How much "environmental benefit per dollar" (benefit per cost)? Low ben/\$-0 Moderate ben/\$-10 High ben/\$-30 Very high ben/\$-50 (50	1			
<u>OTHER FACTORS</u>				
65)			
Misc				
No- <u>0</u> Discussed site details with CD- <u>10</u> Met w/CD on site- <u>15</u>				
This sampleranking criteria is weighted toward applications that have moderate to severe environmental problems, and high to very high benefit solutions. Your QAB is encouraged to customize this to best fit your county's needs. Point Summary: (140 possible points) (140 possible points)				
OTHER CONSIDERATIONS: Some other factors that your local QAB may want to consider:				
 Types of road use (residential, school bus route, timber, agriculture, etc.) Are all necessary permits already in-hand or applied for? 				
Addressing road hazards. Past working relationship with applicant within Program. A required minimum score in order to be eligible for funding. Location of project within MS4 or TMDL or Combined Sewer Overflow regions. Your QAB is encouraged to customize this evaluation to circumstances in your county. You may develop a joint of the project within MS4 or TMDL or Combined Sewer Overflow regions.	t ns.			
Other thoughts	ies.			

Other Considerations

- Are all necessary permits already in-hand or applied for?
- Addressing road hazards.
- A required minimum score in order to be eligible for funding.
- Location of project within MS4 or TMDL or Combined Sewer Overflow regions.
- Presence or absence of "curb and gutter" systems.
- Flooding or winter icing issues on the road.
- Future road use plans (developments, drilling, etc).
- Collaboration with other agencies or projects.

Audio also available via phone: 866-823-7699

Two potential complications:

1) Stream crossing replacements

2) Urban LVRs

Audio also available via phone: 866-823-7699

Stream crossing replacements

 How to compare standalone crossing replacement with "traditional" project.



Other Considerations

Subtotal:

(110)

Stream crossing replacements

Replace "Road Assmt" with "Stream Xing assmt"?

Stream Crossing: Severity of Problem

	1.	Vertical drop at None- <u>0</u>	t outlet of strea <6"- <u>5</u>	m crossing: >6"- <u>20</u>		_ (20)
	2.	Stream Bank Er	rosion (downstr	eam)		
		None- <u>0</u>	Present- <u>5</u>	Severe- <u>15</u>		_ (15)
Draft from a CD 3. Stream Bank Erosion (upstream)						
Braje from a cb		None- <u>0</u>	Present- <u>5</u>	Severe- <u>15</u>		_ (15)
4. Stream Bed Erosion (downstream)				am)		
		None- <u>0</u>	Present- <u>5</u>	Severe- <u>10</u>		_ (10)
	5.	Stream Bed Ero	tream Bed Erosion (upstream)			
		None- <u>0</u>	Present- <u>5</u>	Severe- <u>10</u>		_ (10)
	6.	Stream Bed De	tream Bed Deposition (downstream)			
		None- <u>0</u>	Present- <u>5</u>	Severe- <u>10</u>		_ (10)
	7.	Stream Bed De	Stream Bed Deposition (upstream)			
		None- <u>0</u>	Present- <u>5</u>	Severe- <u>10</u>		(10)
	8.			er body impacted: HQ/EV/drinking water/TNP- <u>20</u>		(20)

Urban LVRs

 How to compare more costly urban projects with "traditional" rural projects project.



Application Ranking Criteria



- Background
- Example Template
- Additional Considerations
- Ideas from Other Districts
- Feedback & Discussion

Audio also available via phone: 866-823-7699

A sampling of topics found on application rankings from Conservation Districts

Unless noted, we are not agreeing or disagreeing with these, just providing them as examples of potential local factors.

Audio also available via phone: 866-823-7699

Additional Stream Classifications

- HQ
- EV
- Trout Stocked
- Wild Trout
- CWF
- WWF

OK: Local Priorities

Audio also available via phone: 866-823-7699

Use of road

- Higher priority to higher use roads.
- Avoiding heavy hauling activities.

OK: Local Priorities

Audio also available via phone: 866-823-7699

Who is applicant

Municipal 20pts

PennDOT 10pts

• Other Opts

NO!

Must provide equal access!

Audio also available via phone: 866-823-7699

Extra points for first time applicants

• First application 10pts

Second application 5pts

Third or greater Opts

OK: Local Priorities

Audio also available via phone: 866-823-7699

Points for MS4 or CSO areas?

- May be important question for LVR projects in some more urban counties.
- Try to tie it to environmental benefit, how you do that is up to you!

OK: Local Priorities

Audio also available via phone: 866-823-7699

 You can make it as simple or complex as you like, but the important thing is to have a ranking criteria!

Final Thoughts

- You can make it as simple or complex as you like, but the important thing is to have a ranking criteria!
- Make sure it is still applicable and will work for LVRs.

Final Thoughts

- You can make it as simple or complex as you like, but the important thing is to have a ranking criteria!
- Make sure it is still applicable and will work for LVRs.
- Take your "draft" ranking criterial out to rank some projects to see how it performs before implementing.

- You can make it as simple or complex as you like, but the important thing is to have a ranking criteria!
- Make sure it is still applicable and will work for LVRs.
- Take your "draft" ranking criterial out to rank some projects to see how it performs before implementing.
- Ask neighboring CDs for input.

- You can make it as simple or complex as you like, but the important thing is to have a ranking criteria!
- Make sure it is still applicable and will work for LVRs.
- Take your "draft" ranking criterial out to rank some projects to see how it performs before implementing.
- Ask neighboring CDs for input.
- Ask Center/SCC for input.

Final Thoughts

- You can make it as simple or complex as you like, but the important thing is to have a ranking criteria!
- Make sure it is still applicable and will work for LVRs.
- Take your "draft" ranking criterial out to rank some projects to see how it performs before implementing.
- Ask neighboring CDs for input.
- Ask Center/SCC for input.
- Share you ranking criteria with potential applicants.


- You can make it as simple or complex as you like, but the important thing is to have a ranking criteria!
- Make sure it is still applicable and will work for LVRs.
- Take your "draft" ranking criterial out to rank some projects to see how it performs before implementing.
- Ask neighboring CDs for input.
- Ask Center/SCC for input.
- Share you ranking criteria with potential applicants.
- Your Ranking Criteria is not permanent. If something is not working, now or a year from now, change it!

NEXT WEBINAR: December 17th 10AM

New Program Forms

Many new forms approved in November with Admin Manual. Grant application, contract, performance report, etc...

Application Ranking Criteria



Background

Example Template

Additional Considerations

Ideas from Other Districts

Feedback & Discussion

Audio also available via phone: 866-823-7699

File Download

Link to ranking criteria example.

Assessment information.

Past Webinars and presentations.

Administrative Manual.