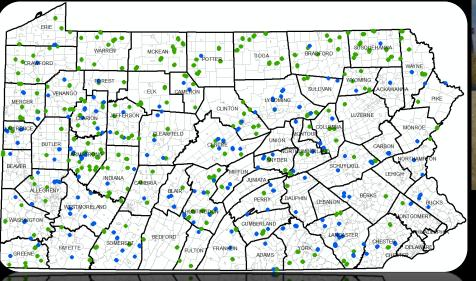
DGLVR Webinar GIS Analysis for CDs



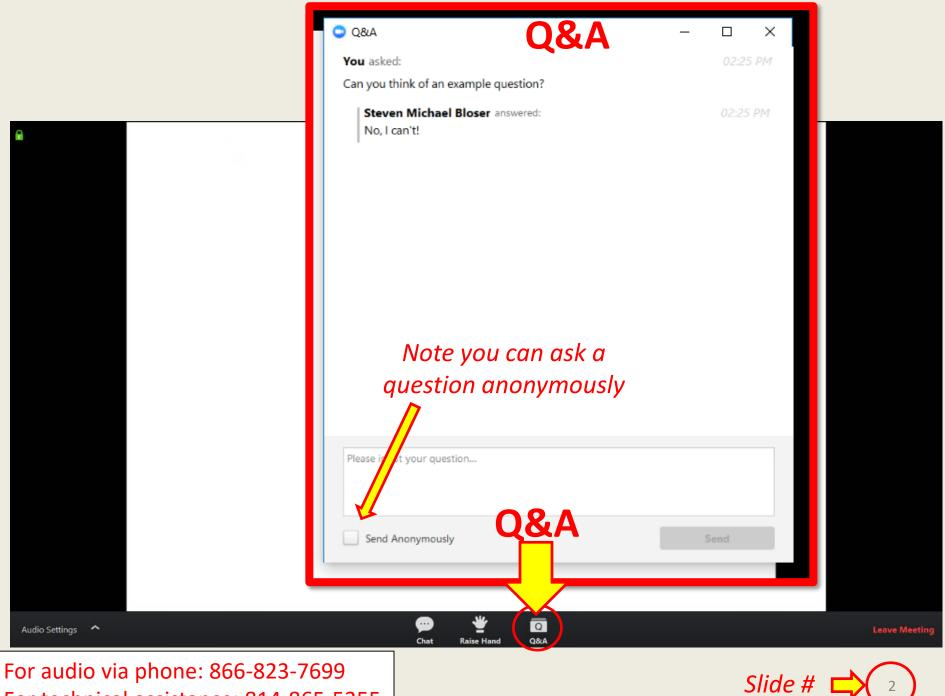
3/7/2019 Starts at 9am

We would like to show actual data today. Are there any (preferably small Program) counties willing to volunteer the use of their data for this webinar? (volunteer using chat or question box)

If you are reading this, then you are successfully seeing the webinar video. Webinar audio should be automatic through your computer, and options can be accessed in the "audio options" button on the bottom left. If you are having audio issues, or are in a location where listening via phone is preferable, audio is also available on the CDGRS conference line at: 866-823-7699.

For technical assistance, call: 814-865-5355



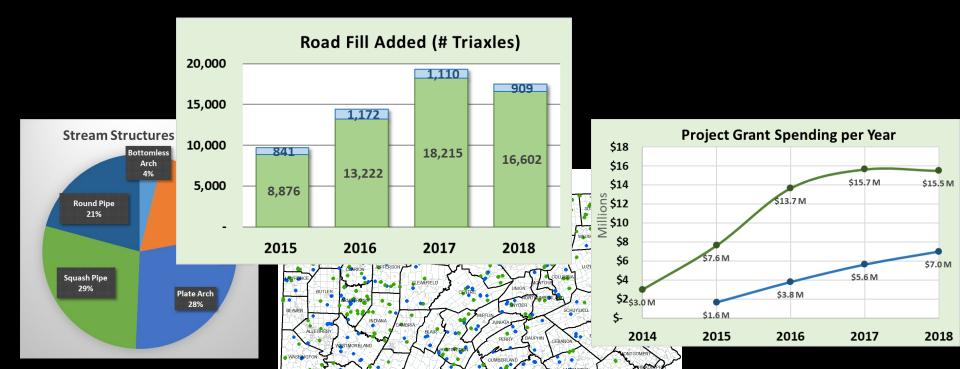


For technical assistance: 814-865-5355

CD GIS Analysis

Purpose:

- Demonstrate some of the data mining and analysis potential that already exists in your GIS
- Help you to pull useful data out for your county, district board, or QAB



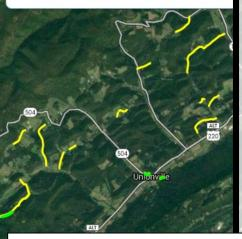
CD GIS Analysis

Fu	nding S	ource:	Dirt a	ind G	iravel 🔻	S Cour	nty:
	Yearly S	Summar	y Rej	port	Project T	otals (2015	+)
	Year	Contrac Coun			ntracted Total	Completed Count	
	2016		0		0.00	1	
	2015		3	5	59,943.00	2	
	2014		0		0.00	3	
	2013		0		0.00	1	
	2012		0		0.00	2	
	2011		0		0.00	2	
	2010		0		0.00	3	
	2009		0		0.00	2	
	2008		0		0.00	3	
	2007		0		0.00	3	
	2006		0		0.00	1	

Internal to GIS

need GIS account to access

ASR Overview (2016/2017) Rep Total Committed: \$ 680,012.68 Image: All Fund Spending Req.: \$ 568,905.00 Image: Costs and Difference: \$ 111,107.68 Image: ASR Cond



Data Exported to Excel

Audio also available via phone: 866-823-7699 For assistance, call: 814-865-5355

Bald Eagle State Fores 92 Penn's Cave Wildlife Park

4

Please note:

- This is a webinar, not a training.
- Don't try to follow along, purpose is to provide an overview.
- Will be recorded so you can view again if needed.

Are there any counties willing to volunteer the use of their data for the webinar? (use chat or question box)