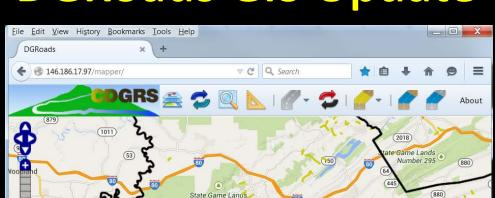
DGRoads GIS Update & Demo



Toggle Fullscreen mode with this button above



7/25/15

Starts at 10am



If you are reading this, then you are successfully seeing the webinar video. In addition to audio on the webinar, we have opened a phone conference line to allow attendees to listen and ask questions directly: 866-823-7699. Please use either the webinar audio or conference line, but not both (will produce feedback).

Audio also available via phone: 866-823-7699

For assistance, call: 814-865-5355



Toggle Fullscreen mode with this button above

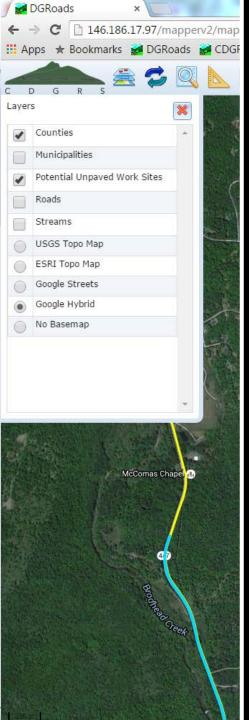




Participant phone lines will be muted until after initial presentation

Audio also available via phone: 866-823-7699

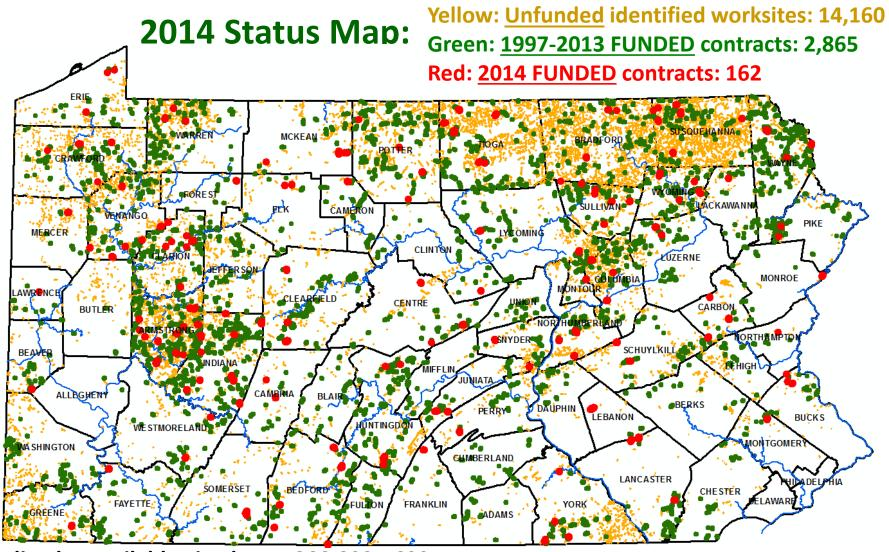
For assistance, call: 814-865-5355



7/24/15

- Overview
- What's the holdup?
- Website and Logins
- Current Status
- Training and Implementation
- Demo

How does DGLVRP use GIS?



Audio also available via phone: 866-823-7699

Old System

- Local Install
 - Permission issues
 - Outdated data
 - Data on CD harddrive
 - No remote access
 - Desktop only
- No overlapping sites


No LVR support

New System

- Web Based
 - Nothing to install
 - Live updates
 - Data on server
 - Access from anywhere
 - Offline and tablet mode

- Can overlap sites
- Includes LVRs

Audio also available via phone: 866-823-7699

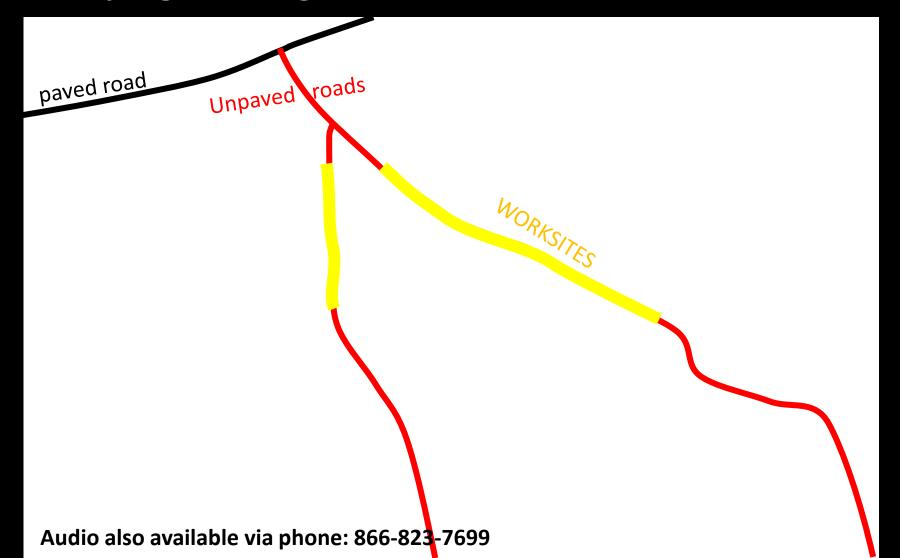



7/24/15

- Overview
- What's the holdup?
- Website and Logins
- Current Status
- Training and Implementation
- Demo

- Not programming, but data related:
- 15,000+ miles of unpaved road
 and 16,000+ identified pollution worksites

All unpaved roads and worksites established from a PennDOT layer from min 1990s.





What was the Delay:



– Not programming, but data related:

 Custom program had to be developed to facilitate correction.

Unpaved roads and worksites had to be <u>MANUALLY</u> corrected.

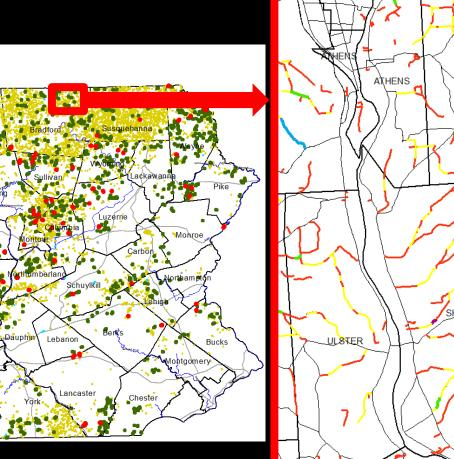
Two interns hired to do the corrections.

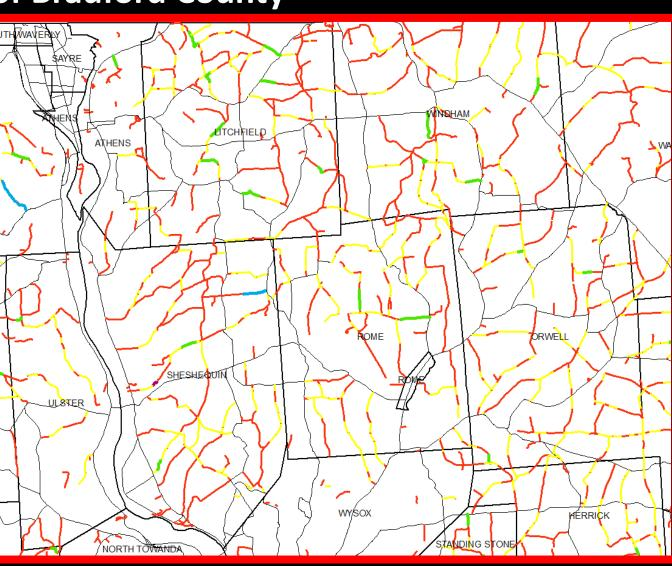




Looks easy, right?

One corner of Bradford County



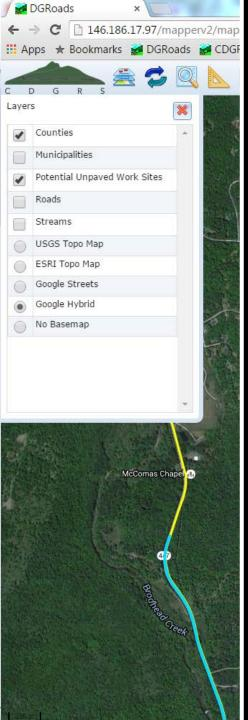


Corrections Status:

- Unpaved roads 100% corrected
- Worksites 90% corrected

Corrections Status:

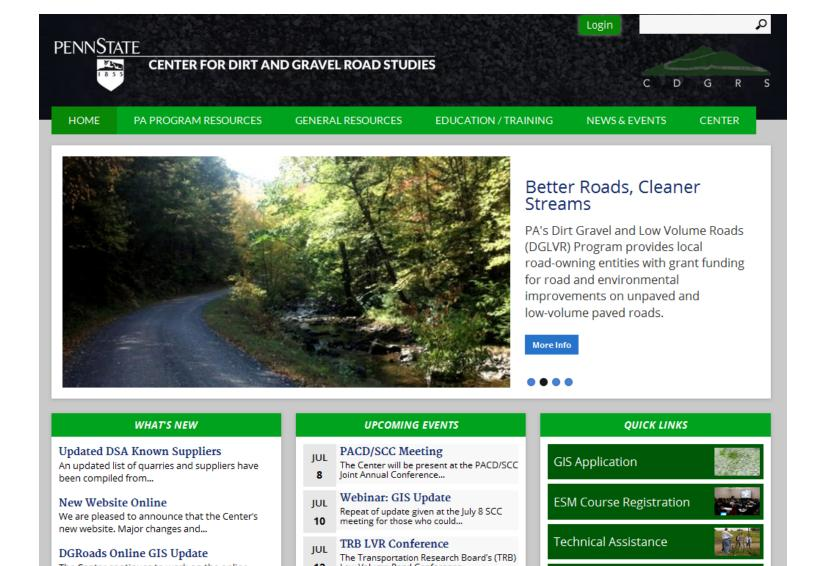
- Unpaved roads 100% corrected
- Worksites 90% corrected
- Thank God for interns...




7/24/15

- Overview
- What's the holdup?
- Website and Logins
- Current Status
- Training and Implementation
- Demo

- www.dirtandgravelroads.org
- New website released in June



- www.dirtandgravelroads.org
- New website released in June
 - Site modernization of design/layout.
 - Mobile friendly.
 - No longer "separate" Center and Program pages
 - Complete update of site content
 - Inclusion of pages specific to each District.
 - Provision for secure GIS login. Functional, but not yet active



Logins


- Public:
 - Statewide <u>viewer</u> only
 - Limited data

Logins

- Public:
 - Statewide viewer only
 - Limited data
- Conservation District
 - Access to edit data within your county
 - Different levels of access: (admin only, projects only, all)
 - Will receive login info at GIS trainings.

<u>Logins</u>

- Public:
 - Statewide <u>viewer</u> only
 - Limited data
- Conservation District
 - Access to edit data within your county
 - Different levels of access: (admin only, projects only, all)
 - Will receive login info at GIS trainings.
- State / Administrative
 - Access to <u>edit</u> statewide data



7/24/15

- Overview
- What's the holdup?
- Website and Logins
- Current Status
- Training and Implementation
- Demo

Overall Status


- Data Corrections 95% complete.
- Worksite functionality complete.
- Current work shifted to data entry forms.
- GIS "test group" in regular contact.

Current Timeline

 Completed basic functionality (D&G + LVR worksite functions and data entry) by workshop (9/29).

Trainings soon after workshop (potentially one before).

 Continue work on reporting, advanced features, and "bells and whistles".



7/24/15

- Overview
- What's the holdup?
- Website and Logins
- Current Status
- Training and Implementation
- Demo

Trainings: (preliminary)

Likely October/November (maybe one earlier)

Likely several around the state.

Likely BYO laptop (with a few loaners)


Trainings: (preliminary)

1-day sessions, 9am to 3pm

~9am to noon: GIS Walkthrough and Training with "dummy data"

Lunch

 ~1pm-3pm: Enter your own sites in your own COUNTY (bring at least 5 of your projects to enter while we provide assistance)



7/24/15

- Overview
- What's the holdup?
- Website and Logins
- Current Status
- Training and Implementation
- Demo

Old System

One of the biggest differences in the new system (aside from LVR functionality and being online) is the ability to <u>overlay worksites in successive</u> <u>years</u>. This required a new approach...



DGRoads GIS Update 2004: stream crossing replacement Centre SPOTTS RD Audio also available via phone: 866-823-7699

DGRoads GIS Update 2009: pipes and underdrain Centre SPOTTS RD Audio also available via phone: 866-823-7699

DGRoads GIS Update 2015: Driving Surface Aggregate Centre Audio also available via phone: 866-823-7699

Old System

Roads



Old System

Unpaved Roads

Roads



Old System

Worksites

Unpaved Roads

Roads



Old System

Worksites

Unpaved Roads

Roads

Note in reality shapes would overlap completely, expanded here for clarification

Old System

<u>Worksites</u>

Unpaved Roads

Roads



New System

Roads (with unpaved/LVR attributes)



Old System

<u>Worksites</u>

Unpaved Roads

Roads



New System

Potential Worksites

Roads (with unpaved/LVR attributes)




Old System

<u>Worksites</u>

Unpaved Roads

Roads

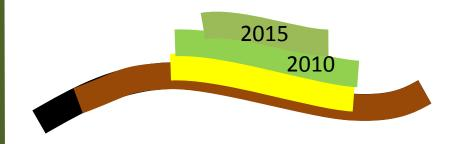


New System

Active/Completed
Worksites (by year)

Potential Worksites

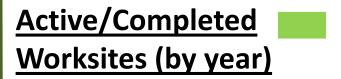
Roads (with unpaved/LVR attributes)



LVR Worksites will work the same way.

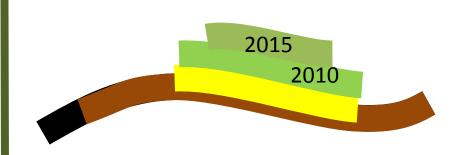
In fact, one of our problems is going to be...

New System









Colors:

Running out of useable colors for all the layers!

